

Green Belt Review

Appendix D: Gedling Borough Council

December 2022



Contents

1	Introduction	3
	Assessment: Edge of Urban Area	
	Assessment: Hucknall	
4	Assessment: Bestwood	18
5	Assessment: Calverton	21
6	Assessment: Ravenshead	27
7	Assessment: Safeguarded Land	32

1 Introduction

- 1.1 Broxtowe, Gedling, Nottingham City and Rushcliffe Councils are working jointly to prepare evidence to support the Greater Nottingham Strategic Plan. As part of this work, the Councils have undertaken a strategic Green Belt Review.
- 1.2 A separate Green Belt Background Paper provides further information regarding Green Belt Policy, the need for a review and how Green Belt issues will be addressed as part of the Strategic Plan.
- 1.3 The review updates the previous assessment and any changes in scoring are made clear in the red text. The review takes into account changes since the last review, such as
 - o development on the ground;
 - o revised conservation area boundaries; and
 - o local plan proposals (housing and employment allocations/sites)
- 1.4 The main report sets out the methodology used for undertaking targeted assessments of the Green Belt and each local authority has its own appendix this appendix relates only to Gedling Borough Council. This review has been prepared to support the Greater Nottingham Strategic Plan and therefore only looks at broad areas. A more detailed assessment of specific sites will be undertaken as part of each Council's Part 2 Local Plan reviews.
- 1.5 The review assesses areas against Assessment Criteria and uses the scoring matrix, set out at Appendix A. These are based on the following purposes of including land in the Green Belt as set out in national planning policy guidance (NPPF):-
 - 1. to check the unrestricted sprawl of large built-up areas;
 - 2. to prevent neighbouring towns from merging into one another;
 - 3. to assist in safeguarding the countryside from encroachment;
 - 4. to preserve the setting and special character of historic towns; and
 - 5. to assist in urban regeneration, by encouraging the recycling of derelict and other urban land.
- 1.6 Lower scores mean that a broad area is, overall, less valuable in terms of the Green Belt.
- 1.7 It should be noted that the Green Belt Review only forms part of the site selection process and decisions regarding whether a site is allocated for development will be dependent on a number of other factors. Other factors, such as landscape, flooding and nature conservation will be the subject of separate assessments and will be given due weight when making decisions about which sites to allocate for development.

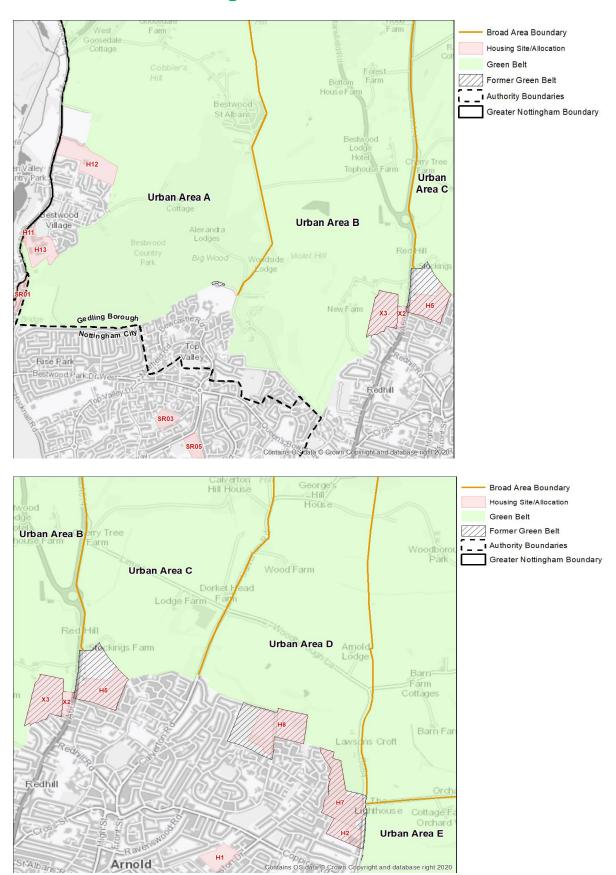
Safeguarded land

1.8 As part of the site selection process informing the preparation of the Greater Nottingham Strategic Plan, consideration will be given as to whether safeguarded land is allocated for development, whether it should remain as safeguarded land or

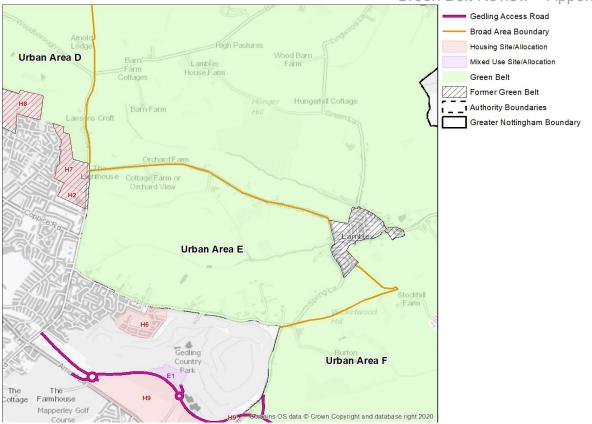
whether it should be designated as Green Belt. As such, this appendix also considers safeguarded land within Gedling Borough as identified within the Council's Local Plan, which comprises the Aligned Core Strategy (Part 1 Local Plan) and Local Planning Document (Part 2 Local Plan), and the assessments of safeguarded land take a consistent approach with that used for the targeted review of the Green Belt. Given that the purpose of this document is to inform preparation of the Greater Nottingham Strategic Plan, only strategic safeguarded land is included. A review of non-strategic safeguarded land will be prepared to support the review of the Part 2 Local Plan and will accompany more detailed Green Belt assessment of specific non-strategic sites. For clarity, the purpose of undertaking these assessments is to help inform decisions about whether existing areas of safeguarded land should remain as safeguarded land, by providing an understanding of how valuable each area is in Green Belt terms.

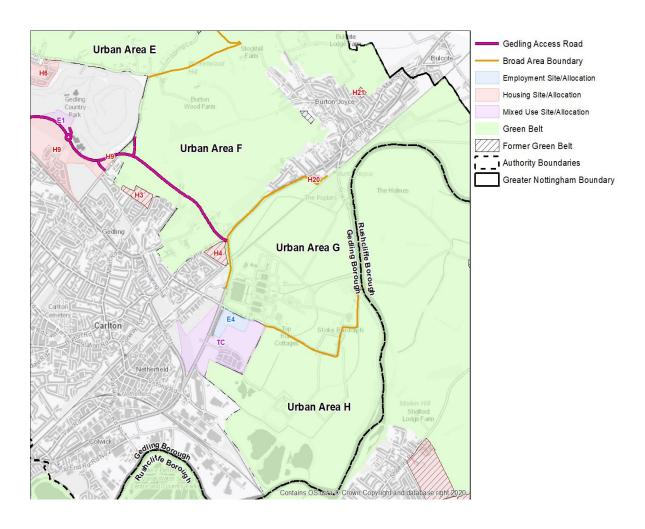
- 1.9 The Local Plan identifies the following areas of safeguarded land:-
 - Top Wighay Farm, Hucknall (46.8ha);
 - Oxton Road/Flatts Lane, Calverton (30.7ha);
 - Moor Road, Bestwood Village (7.2ha);
 - Mapperley Golf Course (46.8ha);
 - Lodge Farm Lane, Arnold (3.9ha);
 - Glebe Farm, Gedling Colliery (3.2ha); and
 - Spring Lane, Lambley (1.8ha)
- 1.10 For the purposes of this assessment, the following three areas of safeguarded land are considered to be strategic due to their size:-
 - Top Wighay Farm, Hucknall (46.8ha);
 - Oxton Road/Flatts Lane, Calverton (30.7ha);
 - Mapperley Golf Course (46.8ha);
- 1.11 As stated above, the review of the four remaining areas of safeguarded land will be considered as part of more detailed Green Belt assessment to support the review of the Local Planning Document.

2 Assessment: Edge of Urban Area



Green Belt Review - Appendix D Gedling Access Road





Settlement:	Urban Area
Broad Area:	A
Has the Green Belt boundary changed since the previous assessment?	No – any changes in this area have been picked up in the assessments of Bestwood Village.
Previous Assessment Score:	16

Criteria	Score	Justification
	(out of 5)	
Check the	3	There is some containment in the south
unrestricted sprawl		west between the urban edge, Nottingham
of settlements		City and Bestwood Village. No defensible boundaries.
Prevent	5	Development would significantly affect the
neighbouring		separation between the urban area and
settlements from		Bestwood Village. The housing allocations
merging into one		at Bestwood are either within the settlement
another		or to the north of the settlement.
Assist in	5	There is no inappropriate development in
safeguarding the		the area.
countryside from		
encroachment		
Preserve the setting	3	Development would impact on Bestwood
and special		Conservation Area although this would be
character of historic		limited by topography. Account has been
settlements		taken of the revised conservation area
		boundary published in November 2020.
Total	16/20	

Settlement:	Urban Area		
Broad Area:	В		
Has the Green Belt boundary changed since the previous assessment?	Yes Account taken of housing allocations X2 (land west of A60 – A) and X3 (land west of A60 – B) within the area and also housing allocation H5 which adjoins the area.		
Previous Assessment Score:	5		
Criteria	Score (out of 5)	Justification	
Check the unrestricted sprawl of settlements	1	The area is well contained in the south with two boundaries to the urban edge. Also contained by topography with ridgeline running east-west but land opens up further north past ridgeline. Defensible boundaries also less evident further north although Lamins Lane has some potential. Area is more contained than Urban Areas 3 and 4 due to the location of the ridge line and the larger area contained by it.	
Prevent neighbouring settlements from merging into one another	1	Development would not decrease gap to Bestwood Village or other settlement. Would reduce gap to Kilarney Park but this is not a defined settlement.	
Assist in safeguarding the countryside from encroachment	2	Some existing inappropriate development largely to the south including the Fire Brigade HQ and Bestwood Lodge Hotel; ribbon development along the A60.	
Preserve the setting and special character of historic settlements	1	Development would have some minor impact on Bestwood Lodge but this is not connected with a historic settlement.	

5/20

Total

Settlement:	Urban Area
Broad Area:	С
Has the Green Belt	Yes
boundary changed	Account taken of housing allocation H5 (Lodge Farm
since the previous	Lane)
assessment?	
Previous	6
Assessment Score:	

Criteria	Score (out of 5)	Justification
Check the unrestricted sprawl of settlements	3	Less containment to the north. Some weak defensible boundaries up to Lime Lane which is strong. Housing allocation H5 rounds off the existing settlement, increasing the score from 2 to 3.
Prevent neighbouring settlements from merging into one another	1	The gap to Calverton is substantial and the impact of any reduction of the gap would be limited due to topography.
Assist in safeguarding the countryside from encroachment	2	Brick works cause significant encroachment to the north. Some ribbon development along the A60
Preserve the setting and special character of historic settlements	1	Development would not result in an impact on the setting of a historic settlement.
Total	7/20	

Settlement:	Urban Area
Broad Area:	D
Has the Green Belt	Yes
boundary changed	Account taken of housing allocations H7 (Howbeck
since the previous	Road/Mapperley Plains) and H8 (Killisick Lane)
assessment?	
Previous	8/20
Assessment Score:	

Criteria	Score (out of 5)	Justification
Check the unrestricted sprawl of settlements	3	Limited containment between the two areas of new development. Less containment towards the ridgeline along Spring Lane/B684. Land opens up along the ridgeline with extensive views to the north. Some strong boundaries. Housing allocations H7 and H8 round off the existing settlement, increasing the score from 2 to 3.
Prevent neighbouring settlements from merging into one another	1	The gaps to Calverton and Woodborough are substantial and the impact of any reduction of the gap would be limited due to topography.
Assist in safeguarding the countryside from encroachment	4	Small area affected by Rugby Club. Impact of clay pit and waste disposal noted but these are temporary and appropriate within the Green Belt.
Preserve the setting and special character of historic settlements	1	Development would not result in an impact on the setting of a historic settlement.
Total	9/20	

Settlement:	Urban Area
Broad Area:	E
Has the Green Belt	No
boundary changed	Account taken of housing allocations H2 (Brookfields
since the previous	Garden Centre), H6 (Spring Lane) and H7 (Howbeck
assessment?	Road/Mapperley Plains) which adjoin the site.
Previous	13/20
Assessment Score:	

Criteria	Score (out of 5)	Justification
Check the unrestricted sprawl of settlements	4	Land falls away from Mapperley Plains/Spring Lane with no containment and is not well connected to the settlement.
Prevent neighbouring settlements from merging into one another	4	Merging with Lambley is a significant issue due to the degree of encroachment on Spring Lane.
Assist in safeguarding the countryside from encroachment	4	Ribbon development on Spring Lane and Catfoot Lane is significant. Some encroachment to the east of Mapperley Plains.
Preserve the setting and special character of historic settlements	1	Development would have no impact on setting/character of Lambley.
Total	13 / 20	

Settlement:	Urban Area
Broad Area:	F
Has the Green Belt	Yes
boundary changed	Account taken of housing allocations H3 (Willow Farm)
since the previous	and H4 (Linden Grove). Account also taken of the
assessment?	Gedling Access Road (now renamed Colliery Way).
Previous	14/20
Assessment Score:	

Criteria	Score (out of 5)	Justification
Check the unrestricted sprawl of settlements	3	There are small areas of containment close to Lambley Lane and Colliery Way which was opened to traffic in March 2022. Otherwise land slopes away from Spring Lane and the urban edge.
Prevent neighbouring settlements from merging into one another	5	Development would result in a significant reduction in the gap between Lambley and the urban area.
Assist in safeguarding the countryside from encroachment	4	Encroachment exists along A612 and, to a lesser extent, to the north along Lambley Lane. Colliery Way now bisects the area.
Preserve the setting and special character of historic settlements	2	Development may have an impact on Gedling House (Listed Building) which has some connection with the historic settlement of Gedling Village.
Total	14 / 20	

Settlement:	Urban Area	
0.0111011101	G	
Broad Area:	G	
Here the Orecan Dalt	N.I.	
Has the Green Belt	No	
boundary changed		ken of the housing allocations H4 (Linden
since the previous	,	H20 (Millfield Close); employment site E4;
assessment?		al Close strategic housing allocation that all
	adjoin the	area. Account also taken of the Gedling
	Access Roa	ad (now renamed Colliery Way).
Previous	12/20	
Assessment Score:		
Criteria	Score	Justification
	(out of 5)	
Check the	4	Very flat area with little containment and
unrestricted sprawl		little connection to the urban area. Some
of settlements		strong defensible boundaries.
Prevent	5	Development would result in merging with
neighbouring		Stoke Bardolph to the east. There would
settlements from		also be a reduction in the gap with Burton
merging into one		Joyce in the north-east.
another		
Assist in	1	Significant level of inappropriate
safeguarding the		development to south west of area (Severn
countryside from		Trent Water).
encroachment		
Preserve the setting	2	Development would impact on the
and special	_	setting/character of Stoke Bardolph.
character of historic		Southing, sharaotor or Stoke Bardolphi.
settlements		
settiements	1	

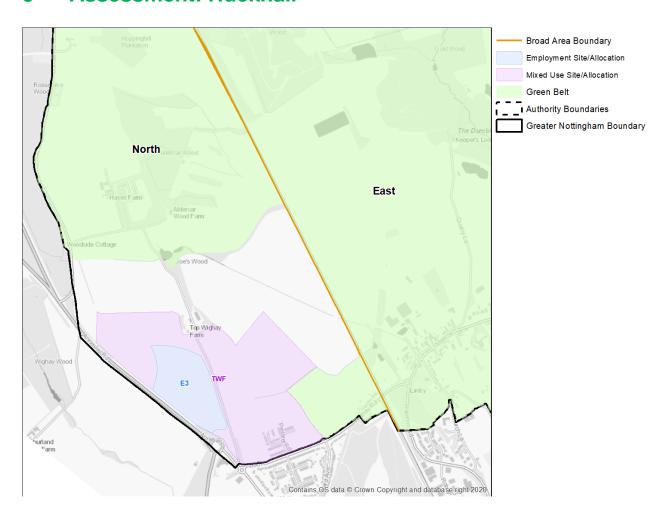
12 / 20

Total

Settlement:	Urban Area
Broad Area:	Н
Has the Green Belt	No
boundary changed	Account taken of employment site E4 and the Teal Close
since the previous	strategic housing allocation that adjoin the Green Belt
assessment?	boundary within the broad area.
Previous	14/20
Assessment Score:	

Criteria	Sooro	Justification
Criteria	Score	Justilication
	(out of 5)	
Check the	3	Area is very flat with little containment but
unrestricted sprawl		well connected to the urban area once Teal
of settlements		Close site completed. No defensible
		boundaries.
Prevent	5	Development would significantly reduce the
neighbouring		gap with Stoke Bardolph. Some proximity
settlements from		to Radcliffe on Trent although separated by
merging into one		River Trent.
another		
Assist in	4	There is some residential development
safeguarding the		along Stoke Lane and the new National Grid
countryside from		sub-station is located nearby.
encroachment		·
Preserve the setting	2	Development would impact on the
and special		setting/character of Stoke Bardolph.
character of historic		
settlements		
Total	14 / 20	

3 Assessment: Hucknall



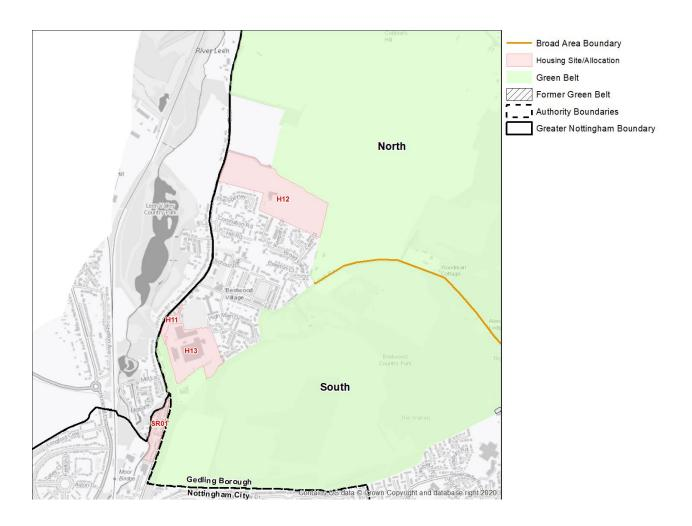
Settlement:	Hucknall
Broad Area:	North
Has the Green Belt boundary changed since the previous assessment?	Yes Account taken of the Top Wighay Farm strategic housing allocation and safeguarded land.
Previous Assessment Score:	N/A

Criteria	Score (out of 5)	Justification
Check the unrestricted sprawl of settlements	4	The area adjoins the Top Wighay Farm safeguarded land and forms a limb into open countryside, although the railway line to the east and Hucknall Road (which leads to Newstead village) to the west form strong defensible boundaries. An isolated area of Green Belt lies between the strategic site and safeguarded land and the railway line. Hucknall (within Ashfield District) lies to the south.
Prevent neighbouring settlements from merging into one another	4	Development would significantly reduce the gap between the Top Wighay Farm safeguarded land and Newstead village.
Assist in safeguarding the countryside from encroachment	3	The area includes some existing inappropriate development, including residential and caravan storage at Hayes Farm. Newstead village old cemetery adjoins Hucknall Road, athough this is appropriate development in the Green Belt.
Preserve the setting and special character of historic settlements	3	There are heritage assets in Newstead village within the northern part of the broad area. The historic settlement of Linby village (including the conservation area) would be particularly affected by development adjoining the railway line to the west of the village. Annesley Hall, Park and Gardens lies within Ashfield District Council but adjoins the area.
Total	14/20	

Settlement:	Hucknall
Broad Area:	East
Has the Green Belt	No
boundary changed	Account taken of the Top Wighay Farm strategic housing
since the previous	allocation and safeguarded land which adjoin the area.
assessment?	
Previous	N/A
Assessment Score:	

Criteria	Score (out of 5)	Justification
Check the unrestricted sprawl of settlements	4	The area adjoins the Top Wighay Farm strategic allocation and safeguarded land to the west and includes the village of Linby. Papplewick lies to the east. Hucknall (within Ashfield District) lies to the south.
Prevent neighbouring settlements from merging into one another	5	Development would significantly reduce the gap between Linby and the Top Wighay Farm strategic allocation to the west, and the gap between Linby and Papplewick to the east.
Assist in safeguarding the countryside from encroachment	3	The area includes a large amount of inappropriate development, which have caused a significant degree of encroachment, particularly to the south of the broad area. However, this primarily relates to the villages of Linby and Papplewick which are washed over by the Green Belt.
Preserve the setting and special character of historic settlements	5	Development of the broad area would have a significant adverse impact on the historic settlements of Linby and Papplewick (including the conservation areas). It is noted that the Conservation Area Appraisal for Linby was reviewed in November 2021 but the review did not include any boundary amendments.
Total	17/20	

4 Assessment: Bestwood



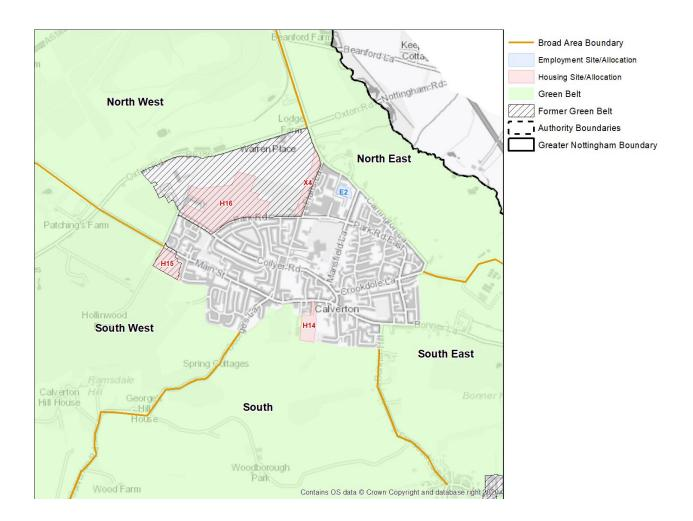
Settlement:	Bestwood
Broad Area:	North
Has the Green Belt	No.
boundary changed	Account has been taken of housing allocation H12
since the previous	(Westhouse Farm to the south and the proposed primary
assessment?	school which has been granted planning permission on
	the safeguarded land to the immediate south of the area)
Previous	11/20
Assessment Score:	

Criteria	Score (out of 5)	Justification
Check the unrestricted sprawl of settlements	3	The area is open with some boundaries with Bestwood Village. Field boundaries and tracks offer defensible boundaries to some extent.
Prevent neighbouring settlements from merging into one another	2	The extent of green belt between Bestwood and Papplewick has narrowed slightly due to the new safeguarded land at Moor Road. However, due to the size of the gap and presence of strong defensible boundaries (former mineral line) there is limited opportunity for coalescence with Papplewick. Some potential for perception of merging with Hucknall to the west.
Assist in safeguarding the countryside from encroachment	4	Although there is some development in the north-east of area, much of this is related to farms or Killarney Park.
Preserve the setting and special character of historic settlements	2	There are heritage assets in the village (notably the conservation area and the Headstock scheduled monument/local interest building) although this area has limited impact on these. Account has been taken of the updated boundary of the conservation area which was published in November 2020.
Total	11/20	

Settlement:	Bestwood
Broad Area:	South
Has the Green Belt	No
boundary changed	Account taken of housing allocations H11 (The
since the previous	Sycamores) and H13 (Bestwood Business Park)
assessment?	
Previous	17/20
Assessment Score:	

Criteria	Score (out of 5)	Justification
Check the unrestricted sprawl of settlements	3	This area is well contained on three sides albeit by Bestwood Village and the urban area.
Prevent neighbouring settlements from merging into one another	5	The land here has an important role in maintaining the separation between Bestwood Village and the urban area
Assist in safeguarding the countryside from encroachment	5	There is no inappropriate development within this area
Preserve the setting and special character of historic settlements	4	This area is immediately adjacent to important heritage assets associated with the character of the village (conservation area and Headstock scheduled monument/local interest building), however, the key features are unlikely to be lost or substantially harmed. Account has been taken of the updated boundary of the conservation area which was published in November 2020.
Total	17/20	

5 Assessment: Calverton



Settlement:	Calverton
Broad Area:	North East
Has the Green Belt	No
boundary changed	Account has been taken of housing allocation X4 (Flatts
since the previous	Lane) which adjoins the broad area.
assessment?	
Previous	11/20
Assessment Score:	

Criteria	Score (out of 5)	Justification
Check the unrestricted sprawl of settlements	4	There is only one edge with the settlement and limited features to act as defensible boundaries. However, the area is not visually disconnected.
Prevent neighbouring settlements from merging into one another	2	The area forms part of the gap to Oxton which would be reduced by development here. The A6097 (Epperstone Bypass) forms a strong defensible boundary
Assist in safeguarding the countryside from encroachment	4	There is some development within this area although this is primarily farm buildings. Timber yard and other inappropriate buildings to north-west of area.
Preserve the setting and special character of historic settlements	1	Isolated from conservation area. Scheduled Monument (Roman Camps) noted but does not form part of the special character or setting of Calverton. It is noted that the Conservation Area Appraisal for Calverton is undergoing review but the boundary amendments likely to be proposed as part of the review are minor in nature.
Total	11/20	

Settlement:	Calverton
Broad Area:	South East
Has the Green Belt boundary changed since the previous assessment?	No
Previous Assessment Score:	13/20

Criteria	Score (out of 5)	Justification
Check the unrestricted sprawl of settlements	4	Small part of area is bounded by settlement on two sides. There are weak defensible boundaries although the area has a degree of visual connection to the settlement.
Prevent neighbouring settlements from merging into one another	4	Development here would reduce the gap to Woodborough but topography is such that the impact of this would be mitigated.
Assist in safeguarding the countryside from encroachment	2	Residential properties on roads out of the village, caravan park and water treatment facility plus restaurant and Environment Agency site further out.
Preserve the setting and special character of historic settlements	3	Development here would have an impact on one part of the conservation area but no other heritage assets would be affected. Impact not increased by topography. It is noted that the Conservation Area Appraisal for Calverton is undergoing review but the boundary amendments likely to be proposed as part of the review are relatively minor in nature.
Total	13/20	

Settlement:	Calverton
Broad Area:	South
Has the Green Belt	No
boundary changed	Account taken of housing allocation H14 (Dark Lane)
since the previous	carried forward from 2005 Local Plan.
assessment?	
Previous	12/20
Assessment Score:	

Criteria	Score	Justification
Criteria	(out of 5)	Justification
Check the unrestricted sprawl of settlements	3	The land rises steeply to the south and some parts of the area are well contained. There are, however, limited defensible features that would contain development
Prevent neighbouring settlements from merging into one another	1	Gap to Arnold is sufficiently wide not to be affected. Topography enhances feeling of separation.
Assist in safeguarding the countryside from encroachment	4	The area contains development associated with farms; some isolated dwellings along Bonner Hill.
Preserve the setting and special character of historic settlements	4	Proximity to large stretch of the Conservation Area and clusters of listed buildings. Rising land results in some impact on setting. Majority of Dark Lane development adjoins Conservation Area. It is noted that the Conservation Area Appraisal for Calverton is undergoing review but the boundary amendments proposed as part of the review are likely to be relatively minor in nature. Scheduled Monument (Fox Wood earthworks) noted but the earthworks are contained such that its setting is very much restricted to its local area.
Total	12/20	

Settlement:	Calverton
Broad Area:	South West
Has the Green Belt	Yes
boundary changed	Account taken of housing allocation H15 (Main Street)
since the previous	
assessment?	
Previous	8/20
Assessment Score:	

Criteria	Score	Justification
	(out of 5)	
Check the unrestricted sprawl of settlements	3	Housing allocation H15 rounds off the existing settlement, increasing the score from 2. Eastern part more contained (by Georges Lane, Hollinwood Lane and topography). Western part less contained with fewer defensible features.
Prevent neighbouring settlements from merging into one another	1	Gap to Arnold is sufficiently wide not to be affected. Topography enhances feeling of separation.
Assist in safeguarding the countryside from encroachment	3	Some inappropriate development in area but mainly located on the higher ground along Georges Lane.
Preserve the setting and special character of historic settlements	2	Some proximity to the Conservation Area but separated by housing which acts as a buffer. It is noted that the Conservation Area Appraisal for Calverton is undergoing review but the boundary amendments proposed as part of the review are lkely to be relatively minor in nature. Listed building present and Scheduled Monument (Fox Wood earthworks) within the South broad area noted but does not form part of the special character or setting of Calverton.
Total	9/20	

Settlement:	Calverton
Broad Area:	North West
Has the Green Belt	Yes
boundary changed	Account taken of housing allocations H16 (Park Road)
since the previous	and X4 (Flatts Lane).
assessment?	
Previous	6/20
Assessment Score:	

Criteria	Score (out of 5)	Justification
Check the unrestricted sprawl of settlements	2	The land south of Oxton Road is well contained by Hollinwood Lane and the existing employment area, H16 housing allocation (which is partly under construction) and safeguarded land. Areas further out less contained and score more highly.
Prevent neighbouring settlements from merging into one another	1	Development here would not reduce the gap with a nearby settlement.
Assist in safeguarding the countryside from encroachment	3	Some limited encroachment along Oxton Road, including residential uses and an electricity substation.
Preserve the setting and special character of historic settlements	1	Isolated from conservation area. It is noted that the Conservation Area Appraisal for Calverton is undergoing review but the boundary amendments proposed as part of the review are likely to be relatively minor in nature. Grade 2 listed building on Oxton Road and Scheduled Monument (Roman Camps) within the North West broad area both noted but the earthworks are contained such that its setting is restricted to its local area.
Total	7/20	

6 Assessment: Ravenshead



Settlement:	Ravenshead
Broad Area:	North
Has the Green Belt boundary changed since the previous assessment?	No
Previous	10/20
Assessment Score:	

Criteria	Score	Justification
	(out of 5)	
Check the	3	There is one boundary with the settlement
unrestricted sprawl		and some defensible boundaries. The
of settlements		topography provides limited containment.
Prevent	2	Development would result in a limited
neighbouring		reduction in the size of the gap between
settlements from		Ravenshead and Blidworth.
merging into one		
another		
Assist in	4	There is little encroachment due to few
safeguarding the		inappropriate developments scattered
countryside from		around the area.
encroachment		
Preserve the setting	1	Development would not have any significant
and special		adverse impact on the heritage assets
character of historic		associated with Ravenshead.
settlements		
Total	10 / 20	

Settlement:	Ravenshead
Broad Area:	East
Has the Green Belt	No
boundary changed	
since the previous	
assessment?	
Previous	12/20
Assessment Score:	

Criteria	Score (out of 5)	Justification
Check the unrestricted sprawl of settlements	4	There is one boundary and few defensible boundaries. The topography is such that there is no containment.
Prevent neighbouring settlements from merging into one another	2	Development would result in a limited reduction in the size of the gap between Ravenshead and Blidworth.
Assist in safeguarding the countryside from encroachment	5	The area does not appear to contain any inappropriate developments or encroachment (only farm buildings).
Preserve the setting and special character of historic settlements	1	Development would not have any significant adverse impact on the heritage assets associated with Ravenshead. There is an isolated Listed Building (Blidworth Dale Grade II) located outside Ravenshead.
Total	12 / 20	

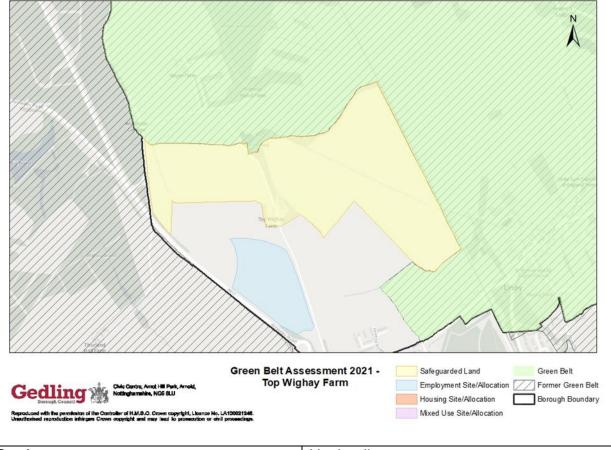
Settlement:	Ravenshead
Broad Area:	South
Has the Green Belt	Yes
boundary changed	Account taken of H17 (Longdale Lane A), H18 (Longdale
since the previous	Lane B), H19 (Longdale Lane C), X5 (Kighill Lane A) and
assessment?	X6 (Kighill Lane B).
Previous	8/20
Assessment Score:	

Criteria	Score (out of 5)	Justification
Check the unrestricted sprawl of settlements	3	Housing allocations to the south of Ravenshead round off the settlement. Only the area to the north of Kighill Lane and east of the A60 is well contained. Beyond these roads there are few defensible boundaries. There are two boundaries with the settlement.
Prevent neighbouring settlements from merging into one another	1	There is no nearby settlement to the south side of the settlement so development would not reduce the size of the gap.
Assist in safeguarding the countryside from encroachment	3	There are some inappropriate developments along Longdale Lane and Kighill Lane which caused some encroachment.
Preserve the setting and special character of historic settlements	1	Development would not have any significant adverse impact on the heritage assets associated with Ravenshead.
Total	8 / 20	

Settlement:	Ravenshead
Broad Area:	West
Has the Green Belt	No
boundary changed	
since the previous	
assessment?	
Previous	11/20
Assessment Score:	

Criteria	Score (out of 5)	Justification
Check the unrestricted sprawl of settlements	5	There is one boundary with the settlement and some weak features to act as defensible boundaries, although the A60 acts as a strong defensible boundary.
Prevent neighbouring settlements from merging into one another	1	Development would not result in a reduction of the gap to Newstead.
Assist in safeguarding the countryside from encroachment	1	There is a large amount of inappropriate developments scattered around the area which has caused a significant degree of encroachment.
Preserve the setting and special character of historic settlements	4	Development would have a moderate to significant adverse impact on the heritage assets associated with Ravenshead i.e. East Lodge and Gates, Gate Piers and Walls Grade II Listed Buildings to Newstead Abbey Park Grade II.
Total	11 / 20	

7 Assessment: Safeguarded Land

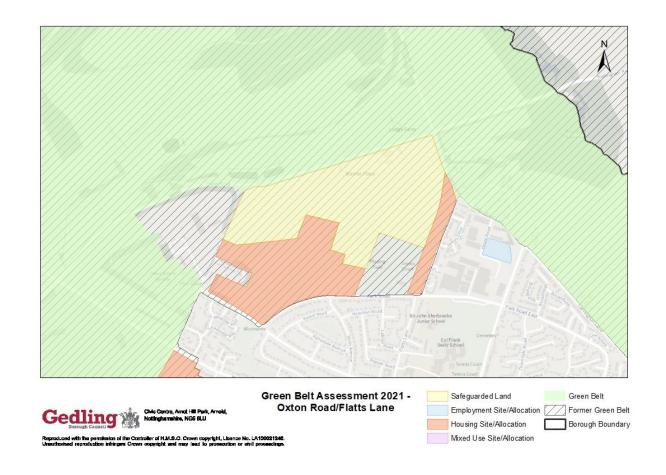


Settlement:	Hucknall
Strategic Safeguarded Land:	Top Wighay Farm

Criteria	Score (out of 5)	Justification
Check the unrestricted sprawl of settlements	2	The site has two boundaries with the Top Wighay Farm development site. Planning permission granted in March 2021 subject to s106 and the scoring assumes the site has been developed. Strong defensible boundaries exist to the east (railway line) and west (A611); a track exists to the east which offers an alternative defensible boundary; boundaries to the north are weaker.
Prevent neighbouring settlements from merging into one another	3	There would be a moderate decrease in the gap with Linby and a minor decrease in the gap to Newstead. The railway line between the site and Linby would prevent development merging completely with Linby.
Assist in safeguarding the countryside from encroachment	5	The site has no inappropriate development although there are some farm buildings (at Top Wighay Farm itself).

Green Belt Review – Appendix D

Criteria	Score (out of 5)	Justification
Preserve the setting and special character of historic settlements	2	The area to the east is close to the Linby Conservation Area, which was reviewed in 2021. Views to and from this area are largely screened by the railway line, existing agricultural buildings and vegetation.
Total	12/20	

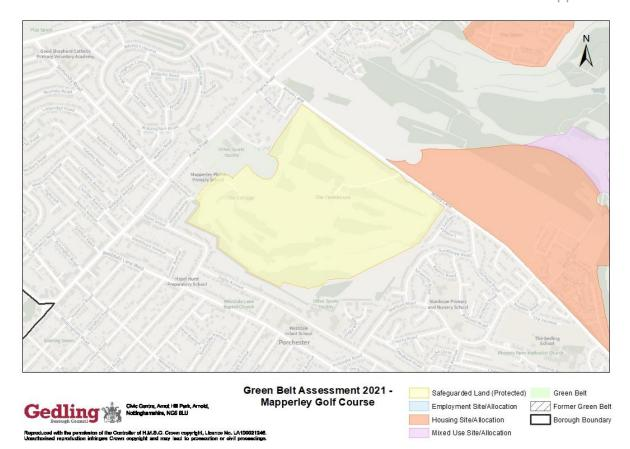


Settlement:	Calverton
Strategic Safeguarded Land:	Oxton Road/Flatts Lane

Criteria	Score	Justification
	(out of 5)	
Check the unrestricted sprawl of settlements	1	The land south of Oxton Road is well contained by Hollinwood Lane, the existing employment area and the X4 and H16 housing allocations (which are partly under construction).
Prevent neighbouring settlements from merging into one another	1	Development here would not reduce the gap with a nearby settlement.
Assist in safeguarding the countryside from encroachment	5	The site has no inappropriate development. Farm buildings adjoin the Oxton Road to the north east of the site.
Preserve the setting and special character of historic settlements	3	Isolated from conservation area. Grade 2 listed building on Oxton Road (Lodge Farm) and Scheduled Monument (Roman Camps) at Whinsall Lane within the wider North West broad area both noted, Development of the

Green Belt Review – Appendix D

Criteria	Score	Justification
	(out of 5)	
		northern part of the site would significantly reduce the present open and rural edge of Calverton and have a moderate to high impact on the setting of both assets.
Total	10/20	



Settlement:	Mapperley
Strategic Safeguarded Land:	Mapperley Golf Course

Criteria	Score (out of 5)	Justification
Check the unrestricted sprawl of settlements	1	The site comprises a golf course within the urban area and does not connect with the wider Green Belt. Arnold Lane forms a defensible boundary to the north east. The site is bounded by Mapperley Plains primary school and existing residential development on three sides, albeit that a footpath separates the golf course from these uses. Digby Park lies to the south east.
Prevent neighbouring settlements from merging into one another	1	Given that the site lies within the urban area, development would not reduce the size of the gap between settlements.
Assist in safeguarding the countryside from encroachment	4	The site comprises a golf course and associated facilities, and are therefore not inappropriate development subject to their impact on openness.

Green Belt Review – Appendix D

Criteria	Score (out of 5)	Justification
Preserve the setting and special character of historic settlements	1	The site will have no adverse impact on one or more conservation areas or heritage assets associated with settlements.
Total	7/20	