

# Preferred Approach: Site Selection Report Appendix C - Nottingham City

December 2022







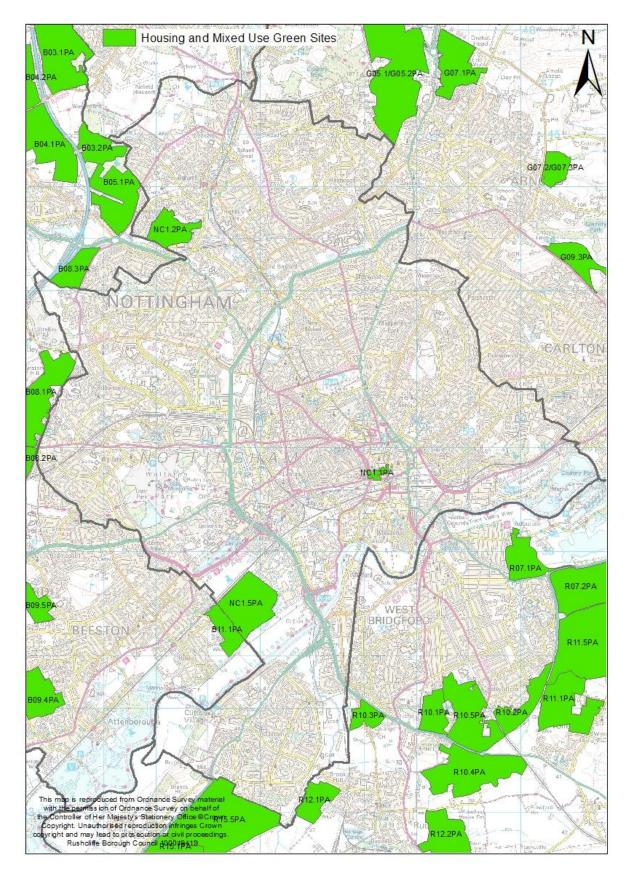


This page has been left blank.

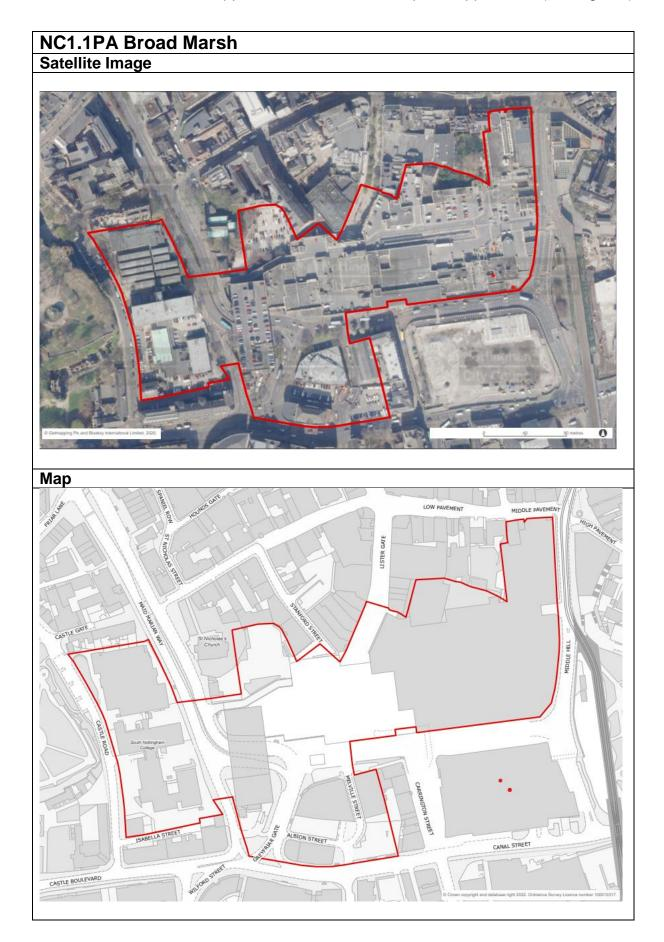
## 1.0 Introduction

- 1.1 This appendix should be read in conjunction with the Site Selection Document Report, which sets out the approach that has been taken to site selection.
- 1.2 This appendix provides details of the site selection process for Nottingham City Council. It includes a series of Site Schedules which present the information and supporting material for each Reasonable Alternative site that has been considered. For each site, two key decisions have been made. Firstly, whether the site <u>could</u> be allocated for strategic development. This decision is taken with reference to the site in isolation. This includes considering whether:
  - the site has practical and achievable means of access to the public highway;
  - if the site is within the Green Belt, there are defensible features which could be used to define the boundary of the Green Belt;
  - the site is being promoted for development;
  - there are other policy designations (such as open space or employment) and evidence suggesting the designation should continue;
  - a significant portion of the site is at risk of flooding;
  - development of the site would cause significant harm to a number of the factors identified (such as heritage, landscape, flooding).
- 1.3 Secondly, consideration has been given as to whether a site <u>should</u> be allocated for strategic development. This is a comparative exercise between the sites being considered. Where it is considered appropriate to recommend the strategic allocation of a site, the whole of the site put forward for development has not automatically been recommended.

Site Reference	Site Name	Comment	Page numbers
NC1.1PA	Broad Marsh	Site is of scale for strategic growth.	3
NC1.2PA	Stanton Tip	Site is of scale for strategic growth. Site was not a Growth Options site but was allocated in the Aligned Core Strategy	7
NC1.5PA	Boots	Site is of scale for strategic growth. Site was not a Growth Options site but was allocated in the Aligned Core Strategy	12



Map of Reasonable Alternative Sites



Factors	Details
SHLAA reference	2259 (Local Plan Site:SR58) and 459 (Local Plan Site SR57)
Size	6.19 hectares remain from 9.56 hectares P2LP sites
<b>No of dwellings/</b> <b>estimated employment</b> <b>aspirations are for a transformational developmen</b> <b>bigluding a mix of around 1</b> ,000 homes, officer, response of the second 1,000 homes, of the second 1,000 h	
floorspace	including a mix of around 1,000 homes, offices, retail, leisure and cultural facilities with green space. The area is subject to the preparation of a masterplan.
Existing Use	Demolished Shopping Centre and College being redeveloped for a mix of uses
Known Land	None
Contamination	
PDL or Greenfield	PDL - Part 1 of Brownfield Land Register
Agricultural Land	No
SHLAA Conclusion	Available Now / Achievable / Developable / Suitable
Growth Options Study Conclusions	Not included in the AECOM Growth Options Study
Compliance with the GNSP Preferred Approach	In or adjoining the existing main built up area of Nottingham
Viability and deliverability	Achievable and Developable

#### Infrastructure

Туре	Comments
Utilities	Electricity - No abnormal requirements.
	Waste Water – Hydraulic modelling required to confirm
	connection locations.
	Water Supply - no abnormal requirements
	Gas - no abnormal requirements.
	IT - no abnormal requirements
Emergency Services	No known abnormal requirements. Close proximity to services and facilities at London Road and Nottingham City Centre
Education	To be determined in consultation with Education Authority
Health	Close proximity to services and facilities at Walk-in Centre and Nottingham City Centre
Blue and Green Infrastructure	To include open space.

Туре	Comments
Community Facilities	Close proximity to services and facilities at Nottingham City Centre, though development at scale proposed may merit and require specific additional provision.
Other	N/A

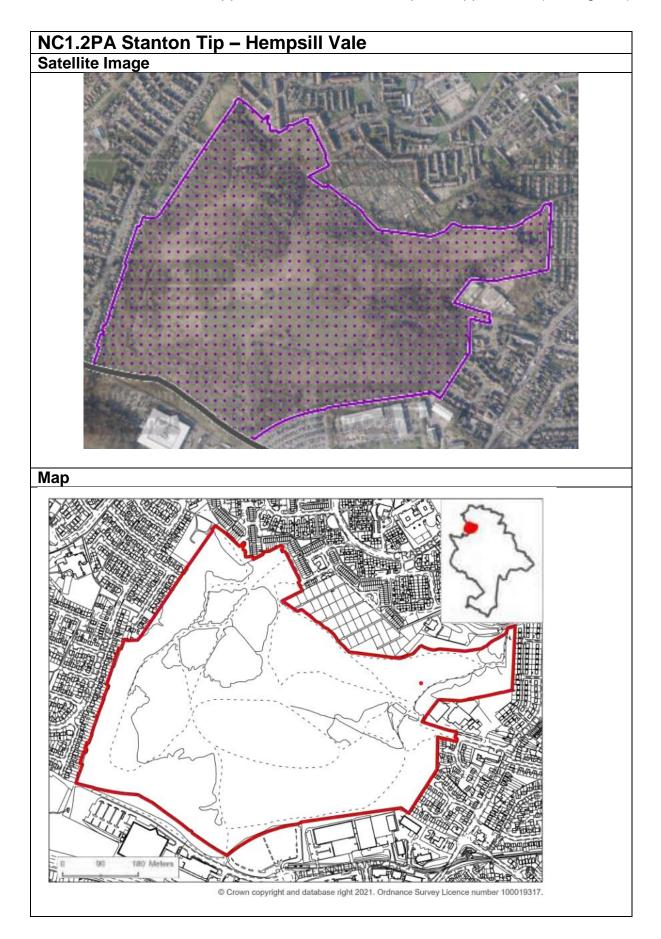
#### Sustainability Appraisal

Objective	Score	Objective	Score
1. Housing	++	9. Brownfield Land	++
2. Employment and Jobs	++	10. Energy and Climate Change	?
3. Economic Structure and Innovation	+	11. Pollution and Air Quality	
4. Shopping Centres	++	12. Flooding and Water Quality	?
5. Health and Well Being	++	13. Natural Environment, Biodiversity, Blue and Green Infrastructure	++
6. Community Safety	?	14. Landscape	0
7. Social Inclusion	+	15. Built and Historic Environment	?
8. Transport	++	16. Natural Resources and Waste Management	-

#### **Other Factors**

Торіс	Commentary
Green Belt	No
Carbon Neutrality	The development would be subject to full environmental analysis as part of the design and planning application process.
	Energy use – the site is located with the full range of services and facilities and consequently scope to minimise the need to travel and therefore more potential to reduce energy use and green house gas emissions from more sustainable means of travel.

Торіс	Commentary
	Homes would need to be developed to achieve low carbon standards.
Impact on Air Quality	The site is within the Nottingham Urban Area agglomeration. The site is also within an Air Quality Management Area therefore potential risk/harm dependent upon proposed uses. Although an AQMA for NO2 Development is unlikely to cause significant additional harm or require an AQMA for PM10 or PM2.5. Ensure site uses have appropriate energy sources (reduce NO2 AND CO2 emissions) and particulate (PM10,PM2.5)emission abatement systems.
Transport / Accessibility	Outstanding access to public transport
Flood Risk	(Train/NET/Bus/Cycle links.) A small part of the site is in Flood Zone 3.
Natural Environment	None
Historic Environment	Heritage assets should be preserved and enhanced with careful consideration to views of the Castle and Lace Market. Castle, Cliff and the Canal Conservation Area. Development should improve prominence and access to the existing visitor attraction focussed on caves. Development proposals should also seek to enhance the setting of the Castel (scheduled Ancient Monument) buildings within the site to the south of Isabella Street, and have regard to the amenity of residential properties on Castle Gate.
Landscape and topography	Not included in the Greater Nottingham Growth Options Study.
Consultation Response	Nottingham Local Access Forum (NLAF) and Pedals both commented that redevelopment should include residential uses. Rushcliffe Green Party commented that a more mixed use of the city centre should be sought, with more high density housing, entertainment and flexible use high quality office space, and importantly the establishment of more green spaces and urban parks. A resident commented that Broad Marsh should become a dynamic place to live, work and play. A resident commented that Broad Marsh should include residential uses.
Conclusion	The site is being considered for allocation because it is a large developable site with a significant amount of development proposed.



Factors	Details	
SHLAA reference	254 (Local Plan Site:SR11)	
Size	42.65 hectares	
No of dwellings/	Predominantly family housing) (500 dwellings).	
estimated employment	Additional uses leisure, community, 5-10 hectares of	
floorspace	employment and potentially small scale local need	
	retail.	
Existing Use	Vacant Colliery Spoil Tip. Used for lower level	
	recreational purposes/open space.	
Known Land	Contamination due to former use as colliery spoil tip.	
Contamination	Historic uses necessitate remediation works with likely	
	duration of 2-3 years. Remediation strategy required as	
	part of master plan and detailed proposals.	
PDL or Greenfield	PDL - Part 1 of Brownfield Land Register.	
Agricultural Land	No.	
SHLAA Conclusion	Available Now / Achievable / Developable / Suitable.	
Growth Options Study	Not included in the AECOM Growth Options Study.	
Conclusions		
Compliance with the	In or adjoining the existing main built up area of	
GNSP Preferred	Nottingham.	
Approach		
Viability and	Achievable and Developable.	
deliverability		

#### Infrastructure

Туре	Comments
Utilities	Electricity - No abnormal requirements.
	Waste Water – Hydraulic modelling required to confirm
	connection locations.
	Water Supply - no abnormal requirements.
	Gas - no abnormal requirements.
	IT - no abnormal requirements
Emergency Services	No known abnormal requirements. Close proximity to services and facilities at Bulwell Town Centre and
	nearby Crabtree Farm.
Education	To be determined in consultation with Education Authority
Health	Close proximity to services and facilities at Bulwell Town
	Centre and nearby Crabtree Farm.
Blue and Green Infrastructure	Used for lower level recreational purposes/open space.
Community Facilities	Close proximity to services and facilities at Bulwell Town Centre and nearby Crabtree Farm, though development

Туре	Comments
	at scale proposed may merit and require specific additional provision.
Other	N/A

#### Sustainability Appraisal

Objective	Score	Objective	Score
1. Housing	+	9. Brownfield Land	++
2. Employment and Jobs	+	10. Energy and Climate Change	?
3. Economic Structure and Innovation	+	11. Pollution and Air Quality	?
4. Shopping Centres	+	12. Flooding and Water Quality	?
5. Health and Well Being	++	13. Natural Environment, Biodiversity, Blue and Green Infrastructure	0
6. Community Safety	?	14. Landscape	?
7. Social Inclusion	0	15. Built and Historic Environment	0
8. Transport	++	16. Natural Resources and Waste Management	-

#### **Other Factors**

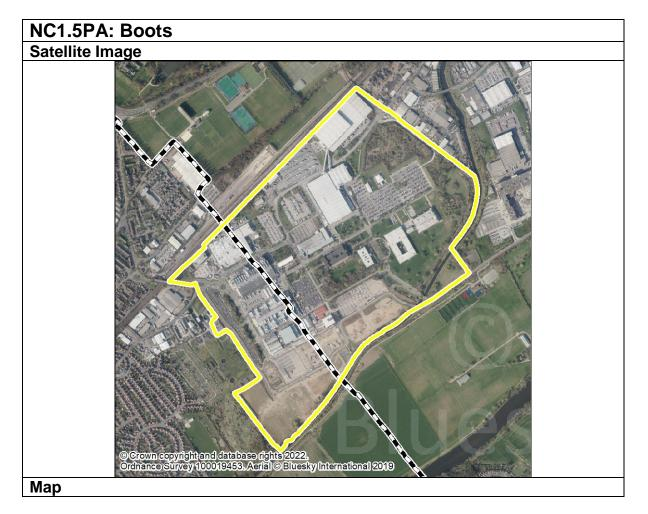
Торіс	Commentary
Green Belt	No
Carbon Neutrality	The development would be subject to full environmental analysis as part of the design and planning application process.
	Energy use – the site is located with the full range of services and facilities and consequently scope to minimise the need to travel and therefore more potential to reduce energy use and green house gas emissions from more sustainable means of travel.
	Housing would need to be developed to achieve low carbon standards.

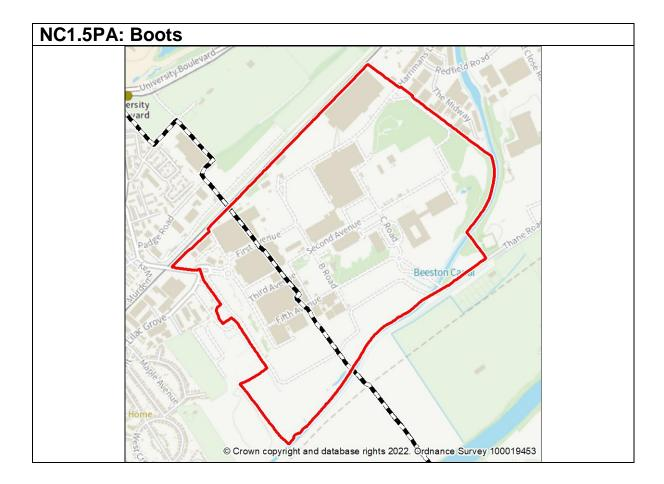
Торіс	Commentary
Impact on Air Quality	The site is not within the Nottingham Urban Area Agglomeration Zone The site falls into an AQMA as the whole City is an AQMA. Development unlikely to cause additional harm. The ground is likely to be contaminated Cover layers are likely to be required in all private gardens / landscaped. In terms of the risks from ground gas EPG recommended an Amber 2 level of gas protection in all buildings including garages, outbuilding etc & also recommended that permitted development rights which extend or alter the original footprint of any building be restricted & require planning permission to ensure that suitable ground gas protection measures are incorporated into the extension construction & that this is independently verified.
Transport / Accessibility	Good access to public transport (NET/Bus links.) A link to Cinderhill Road would be the primary route to the site. Irwin Drive and Millennium Way West could be secondary routes, given size of site. Further assessment of traffic capacity impacts on the local network required at planning application stage considering possible large scale of the development. Regular bus services operate on Cinderhill Road. Pedestrian connections would link to Phoenix Park NET stop. Local cycle route connections to NCN6 cycle route. No abnormal issues anticipated. Transport assessment and further highway requirements as part of master- planning work, to also acknowledge existence of informal rights of way.
Flood Risk	Whilst the site is located outside of the floodplain (Zone 1), there is the potential for localised overland flooding due to the steepsided slopes. Site over 1ha so site specific SFRA required. This site is underlain by a Principal Aquifer - Nottm Castle Sandstone Formation. Culvert runs below part of the site and may restrict developable area/provide opportunities for Green Infrastructure provision. Topography of site to be considered re surface/sewer flooding.
Natural Environment	Stanton Pond and Pasture Local Wildlife Site (LWS) within the eastern portion of the site and Springhead Woodland LWS close by.
Historic Environment	No identified constraints relating to historic interest or archaeology.
Landscape and topography	Not included in the Greater Nottingham Growth Options Study
Consultation Response	No comments

Торіс	Commentary
Conclusion	The site is being considered for allocation because it is a large developable site with a large amount of development proposed. It was allocated in the Core Strategy and does not have planning permission.

## NC1.5PA – Boots

The Boots site lies within Broxtowe (B11.1PA) and Nottingham City (NC1.5PA). Joint assessments, assessing the site as a whole, have therefore been produced in relation to the Sustainability Appraisal, the site selection document and heritage assessments.





Factors	Details
SHLAA reference	Broxtowe: SHLAA reference 0237 (Part of Site) City: SHLAA reference 458
Size	115 hectares (full site)
No of dwellings/ estimated employment floorspace	<u>Dwellings</u> 675 (full site) Reserved Matters for 622 dwellings (216 in Nottingham City and 406 in Broxtowe Borough).
	<u>Employment Floorspace</u> Major existing employment site. Outline permission for 82,000sqm of employment floorspace.
Existing Use	Employment (manufactoring, industry, offices, research)
Known Land Contamination	0.56% (0.17ha) of site in Beeston Sewage Works (Lilac Grove, Beeston, Nottinghamshire)
PDL or Greenfield	Previously developed land
Agricultural Land	No
SHLAA Conclusion	BBC: Allocated as a strategic site in the Aligned Core Strategy which was adopted in September 2014. Outline planning application (14/00515/OUT &

Factors	Details
	14/02038/POUT ) for 675 dwellings (split between Broxtowe and Nottingham City) approved. Reserved Matters for 406 dwellings in Broxtowe and for 216 units within the City currently pending consideration. Evidence received from developer regarding proposed build out rate. City: SHLAA reference 458 (Local Plan Site:SR45)) - Available Now / Achievable / Developable / Suitable.
Growth Options Study Conclusions	Did not form part of the Growth Options Study.
Compliance with the GNSP Preferred Approach	In or adjoining the existing main built up area of Nottingham.
Viability and deliverability	Viability considered as part of the planning application.

#### Infrastructure

Туре	Comments
Utilities	ElectricityNo abnormal requirements identified but further inputwould be required from consultees.GasNo abnormal requirements identified but further inputwould be required from consultees.Water SupplyNo abnormal requirements identified but further inputwould be required from consultees.Water SupplyNo abnormal requirements identified but further inputwould be required from consultees.Waste WaterNo abnormal requirements identified but further inputwould be required from consultees.IT/CommunicationsNo abnormal requirements identified but further inputwould be required from consultees.
Emergency Services	Considered as part of planning application.
Education	Considered as part of planning application. Education contributions secured. There are 3 Primary Schools in close proximity to the site. The closest is 719m from the site and the furthest out of the 3 is 838m from the site.
Health	Considered as part of planning application.

Туре	Comments
Blue and Green Infrastructure	Enhancements considered as part of planning application. Adjacent the Nottingham Canal. Proposals include Blue and Green Infrastructure provision.
Community Facilities	Mix of uses granted as part of planning permission.
Other	N/A

### Sustainability Appraisal

Objective	Score	Objective	Score
1. Housing	++	9. Brownfield Land	++
2. Employment and Jobs	++	10. Energy and Climate Change	?
3. Economic Structure and Innovation	++	11. Pollution and Air Quality	
4. Shopping Centres	+	12. Flooding and Water Quality	-
5. Health and Well Being	+	13. Natural Environment, Biodiversity, Blue and Green Infrastructure	0
6. Community Safety	?	14. Landscape	0
7. Social Inclusion	++	15. Built and Historic Environment	0
8. Transport	++	16. Natural Resources and Waste Management	0

#### **Other Factors**

Торіс	Commentary
Green Belt	Site is not in the Green Belt.
Carbon Neutrality	Considered as part of the planning application.
Impact on Air Quality	The site is within Nottingham City Air Quality Managaement area.
	NO2 Agglomeration Zone: 94.7% (29.21ha) of site in NO2 Agglomeration Zone.
	NO2 Agglomeration Zone:

Торіс	Commentary
	94.7% (29.21ha) of site in NO2 Agglomeration Zone.
Transport / Accessibility	Considered as part of planning application. New link road provided.
	Public Transport: The closest bus stop is 39m from the site. There is also a tram stop 640m from the site and another tram stop which is 704m from the site.
	Accessibility: 1 Public Rights of Way dissects the site. There is also a Public Rights of Way within 50m of the site and another Public Rights of Way within 250m of the site.
Flood Risk	River Flooding: 77.78% (23.99ha) of site in Flood Zone 3 99.16% (30.59ha) of site in Flood Zone 2
	Surface Water Flooding: 0.25% (0.08ha) of site in Surface Water Flood Map 1 in 30
	11.74% (3.62ha) of site in Surface Water Flood Map 1 in 100
	11.74% (3.62ha) of site in Surface Water Flood Map 1 in 1000
	Areas Benefitting Flood Defences: 90.88% (28.03ha) of site in Areas Benefitting Flood Defences
	Ground Water Flooding: 0.11% (0.04ha) of site in >= 50% <75% (Clearwater and Superficial Deposits Flooding) 1.36% (0.42ha) of site in >= 25% <50% (Clearwater and Superficial Deposits Flooding) 98.53% (30.39ha) of site in >= 50% <75% (Superficial Deposits Flooding)
	Detailed River Network: Below Surface Watercourse (Culvert) dissects site for 138.32m Surface Watercourse (Secondary River) dissects site for 370.49m
Natural Environment	Agricultural Land Classification: 0.27% (0.08ha) of site in GRADE 3 17.03% (5.25ha) of site in NON AGRICULTURAL 82.7% (25.51ha) of site in URBAN

Торіс	Commentary
	Local Wildlife Sites: 0.02% (0.01ha) of site in 'A valuable aquatic habitat in an urban setting with local species on walls'
Historic Environment	There are 4 Listed Buildings within the site boundary - Building D10; Building D34; Building D90 and Building D6.
	Local Interest Buildings: There is 1 Local Interest Building within the site boundary. 1.81% (0.56ha) of site in Building D1 Soap Factory.
	Heritage assets have been considered as part of the planning application.
Landscape and topography	The Boots site is a previously-developed site in the urban area, which has been cleared for development.
	It is unknown at this stage as to whether a new landscape character could be created or whether any features could be conserved, enhanced or restored.
	The Boots site is not covered by the Greater Nottingham Growth Options Study 'Broad Areas'.
Consultation Response	A resident commented that a priority raised was the inclusion of green corridors and green spaces as part of the urban planning e.g. to keep a green corridor for both wildlife and human social recreation needs between Beeston Rylands and the Boots development site.
Conclusion	It is proposed that the site, which is allocated in the Broxtowe Part 2 Local Plan and Nottingham City Part 2 Local Plan, should be carried forward as part of the GNSP as the site is currently under development.